NAS-JRB Willow Grove Base Reuse Master Plan and Implementation Strategy

Community Planning Charrette



Horsham Township, PA

June 10-11, 2011



COMMUNITY DESIGN CHARRETTE

Agenda

1. Review of Community Charrette Process

2. Community Input

- Land Use Definitions
- Issues and Concerns

3. Preliminary Land Use Ideas

4. Next Steps

5. Questions and Answers

Review of Community Charrette Process

Redevelopment Plan Design Charrette Breakout Sessions

Definition of Land Use Elements

Breakout Session Agenda

- Review Site Framework & Constraints
- Planning Exercise No. 1 Define Employment Uses
- Planning Exercise No. 2 Define Residential Uses
- Planning Exercise No. 3 Define Other Supportive Uses
- Planning Exercise No. 4 -Define Open Space & Recreation Needs



Redevelopment Plan Design Charrette Process – Development Framework

Airport Plan

Non-Airport Plan



• 270 people attended the afternoon session

Redevelopment Plan Design Charrette Process

• 248 people attended the night session



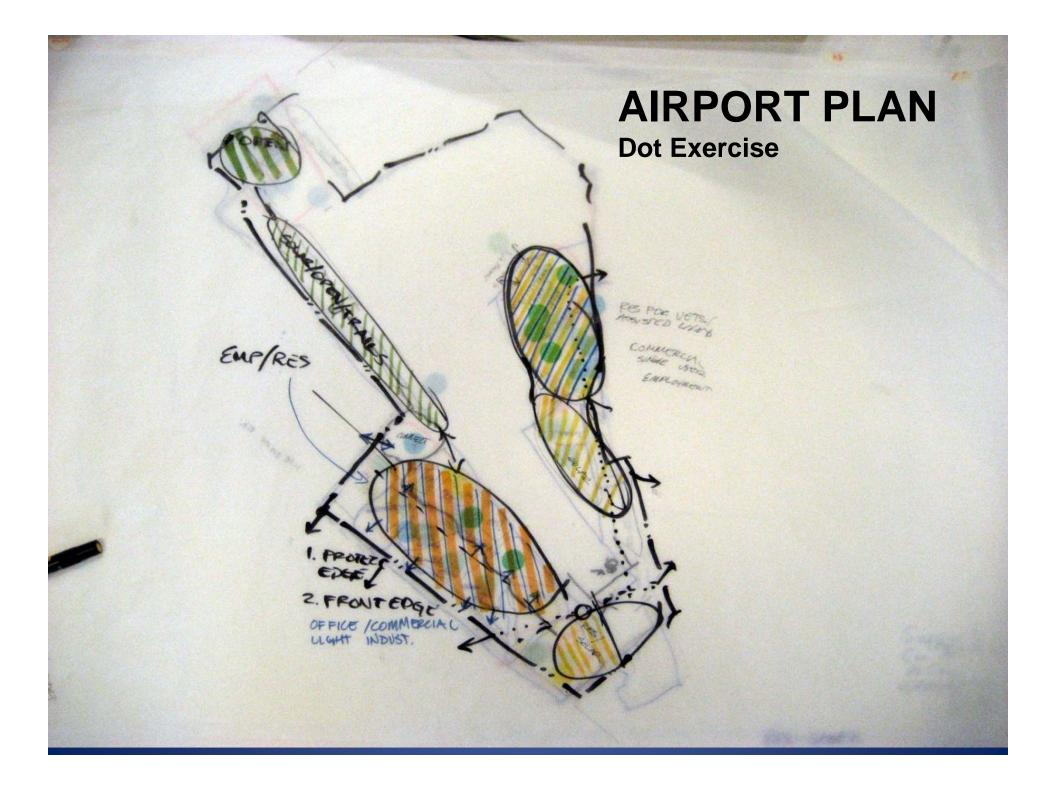


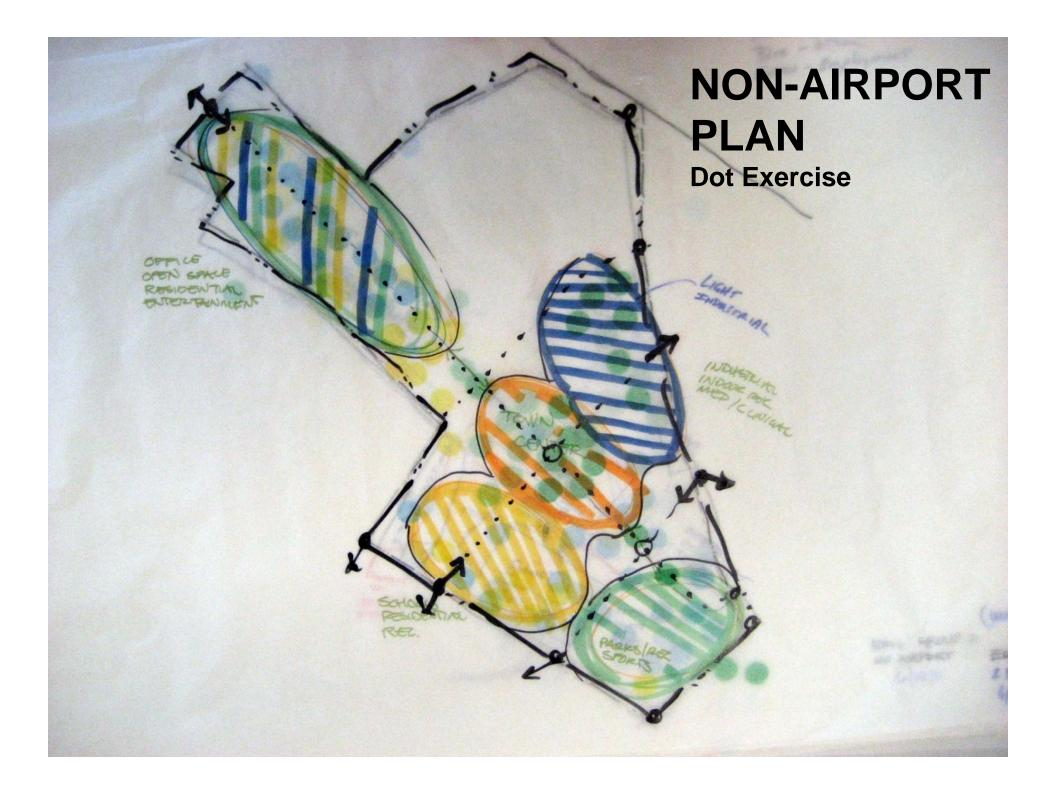




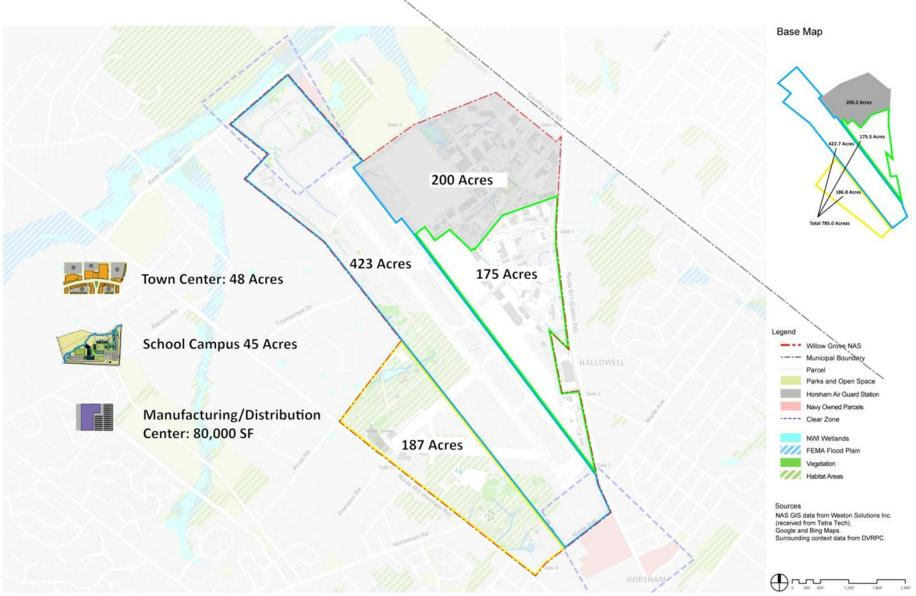








Redevelopment Plan Acreage Comparison





Community Input on Land Uses: Employment

Town Center:

- Sense of place and community or Main Street for Horsham
- Unique identity that draws on Horsham's heritage
- Mixed uses: retail, residential, entertainment
- Open space and pedestrianfriendly
- 2 x 3 block area
- ✤ Limit to 4 stories
- Compatibility with airport scenario?

Office Space:

- ✤ Higher-wage jobs
- Science/technology, green technology
- Corporate/regional headquarters
- University partnership with R&D
- Meeting/conference facilities





Community Input on Land Uses: Employment (cont'd)

Commercial / Light Industrial:

- Clean manufacturing, 'Green' industries
- Pharmaceuticals, Cyber, IT, R&D
- Military/defense contracting
- ✤ Large users
- Market driven mix/diversity

Retail:

- No strip malls, no big box development
- Unique and integrated mix of shops, convenience, restaurants, entertainment

Others:

- Medical offices, hospital, clinics, elderly care, social services
- Satellite university/college campus
- Expo center/conference center



Community Input on Land Uses: **Residential**

Residential:

- Affordable senior housing
- ✤ 55+ communities
- Subsidized housing for veterans (small scale)
- Assisted living, CCRCs
- No high density
- Mix of single family and other
- Walkable communities tied to open space
- Sensitive to the impacts on the school district
- Low to medium density "garden –style" units
- Limit large-lot estate homes
- Build traditional neighborhoods
- Compatibility with airport scenario





Community Input on Land Uses: Other Supportive Uses

Other Uses:

- Cultural/performing arts center
- Outdoor amphitheater
- Museum or memorial: Navy/aviation heritage
- Multi-purpose community center, meeting space
- Regional athletic, gymnasium, and swimming center
- Indoor/outdoor theme park or water park
- Family entertainment center: theater, bowling
- Elementary/middle schools
- YMCA and other community recreational uses
- Police/fire training facilities
- Renewable energy: Solar, wind, natural gas
- Minor league baseball stadium
- Churches
- Link to train station from Town Center



Community Input on Land Uses: Open Space & Recreation

Open Space / Recreation:

- Build on Horsham's excellent park system
- Integrated hiking/biking and exercise trails
- Lighted athletic fields with parking and seating
- Preserve natural areas and establish buffers
- Picnic areas within parks
- Integrate open space within development toward destinations
- Township pool
- Bocce, tennis, frisbee golf, volleyball
- Manmade reservoir or lake
- Campgrounds
- ✤ Teen center/skate park
- Bike lanes within roadway network
- Community-supported agriculture/farming
- Storm water management

ISSUES/CONCERNS

Land Use

- Who cleans up contaminated land and to what level?
- What are the tax implications of the various land uses?
- What are the traffic implications?
- Will the proposed uses be economically feasible?
- Market analysis/Development phasing
- What will the land cost?


ISSUES/CONCERNS

BRAC Process

- Who makes final decision for the land?
- Who will finance, demolish and develop the project?
- What is the timing of the redevelopment?
 When will construction start?
- What control will Horsham have over an airport? Can future airport uses be regulated?
- Can more NOI's be submitted?
- Can the Reuse Plan be changed?
- Can the Navy reject the Reuse Plan?

OTHER OBSERVATIONS

- Balanced design plan
- Be Unique create a sense of place
- Economic diversity is critical
- Size and design of Town Center should meet local needs
- Plan should reflect the needs of our children







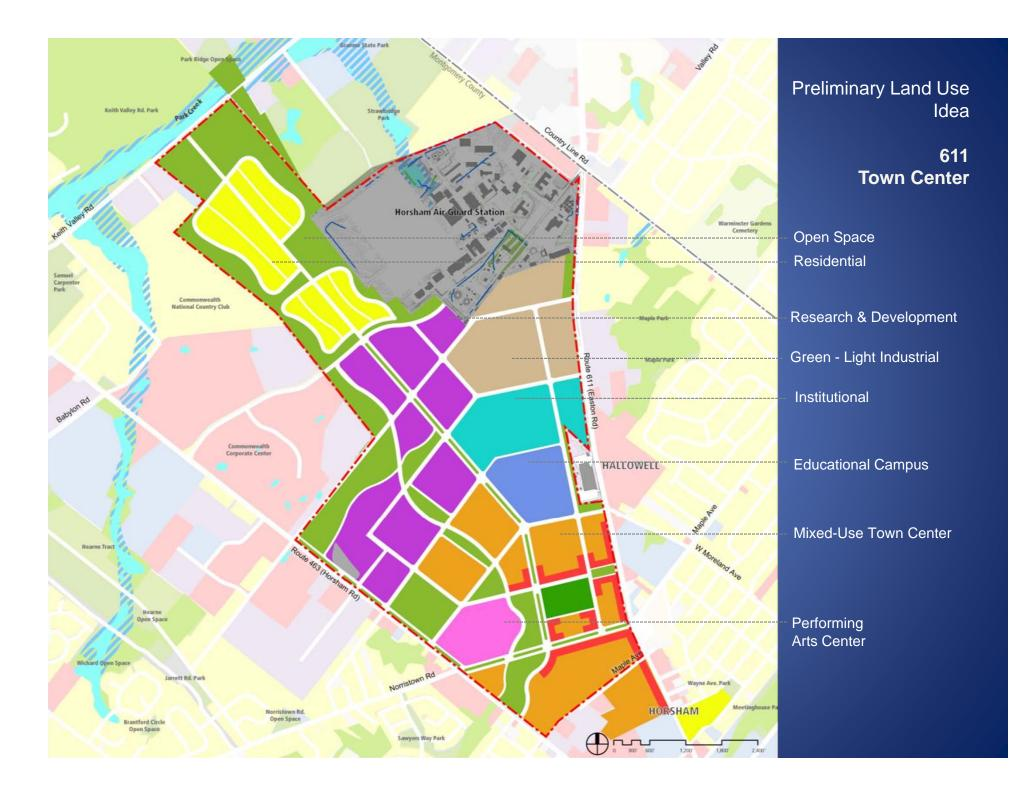
Land Use Ideas: Examples Ann's Choice Senior Living - Warminster





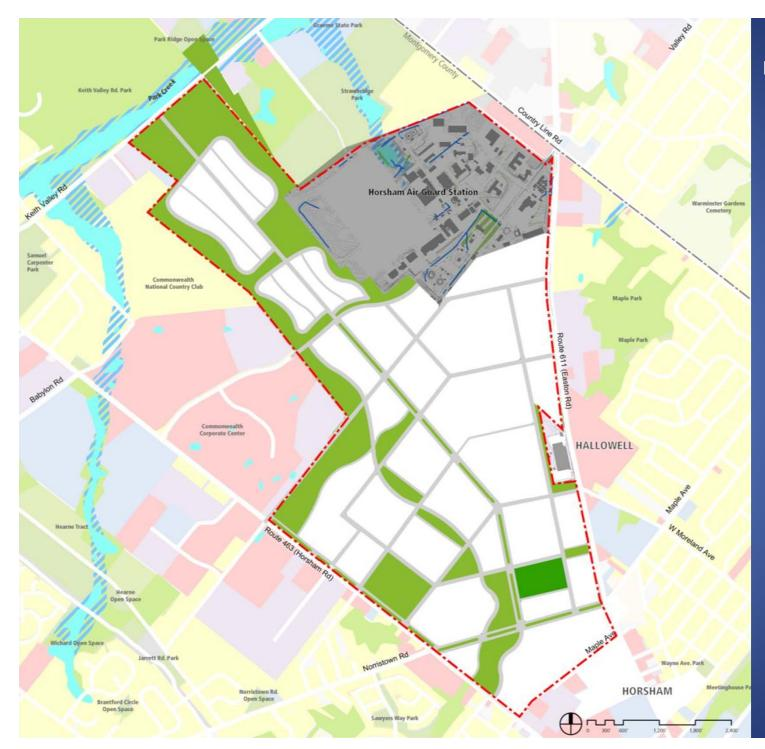
Land Use Ideas: Examples Family Recreation Center - Arnolds





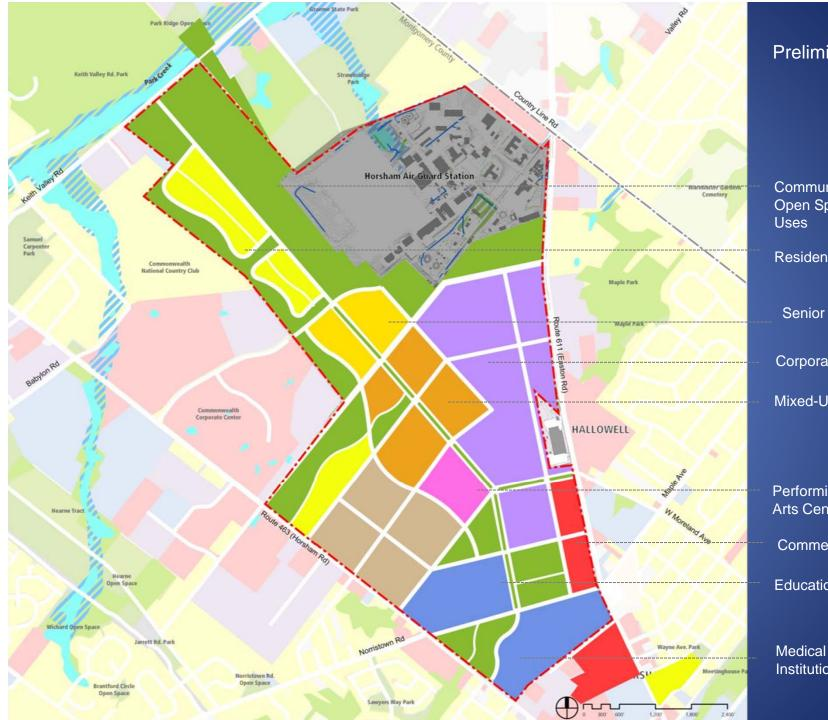


> 611 Town Center Street Network



Preliminary Land Use Concept

> 611 Town Center Open Space Network



Central **Town Center**

Community Agriculture Open Space / Supporting

Residential

Senior housing

Corporate Headquarters

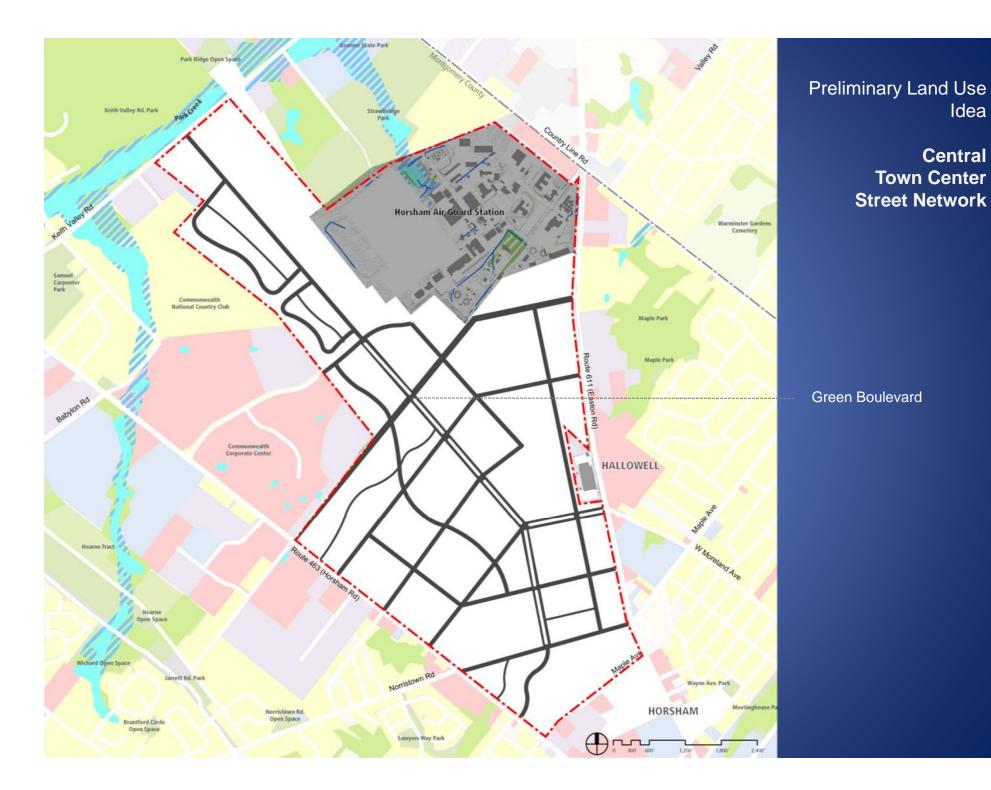
Mixed-Use Town Center

Performing Arts Center

Commercial

Educational Campus

Medical Related Office / Institutional

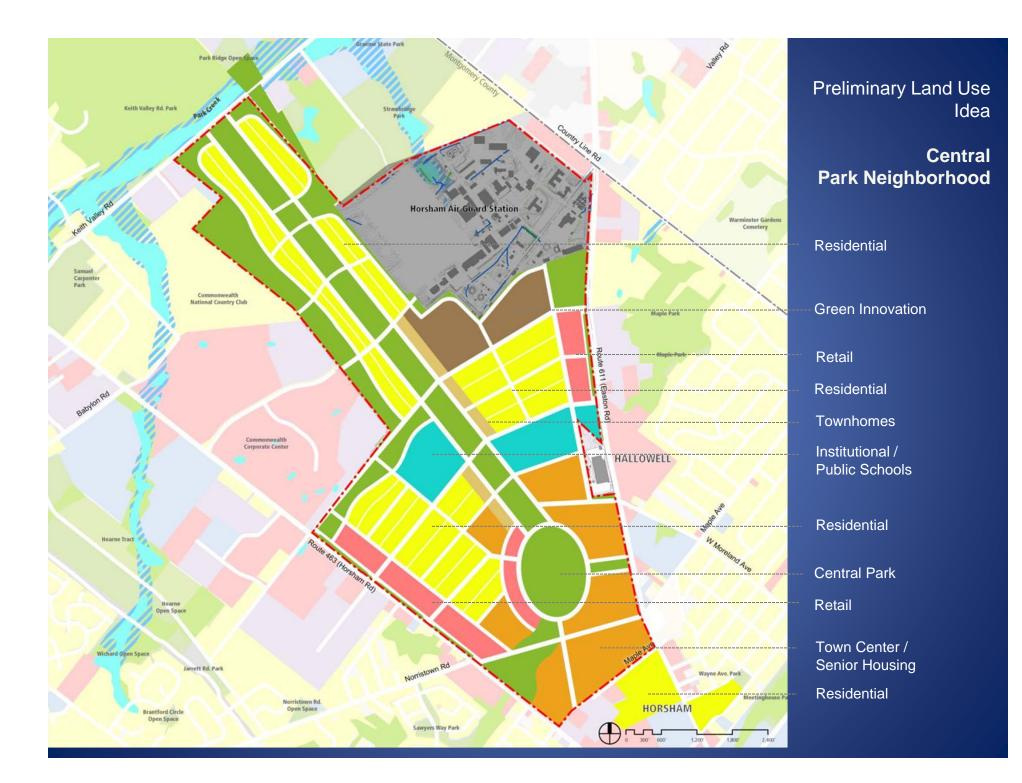


Idea

Central



> Central Town Center Open Space Network





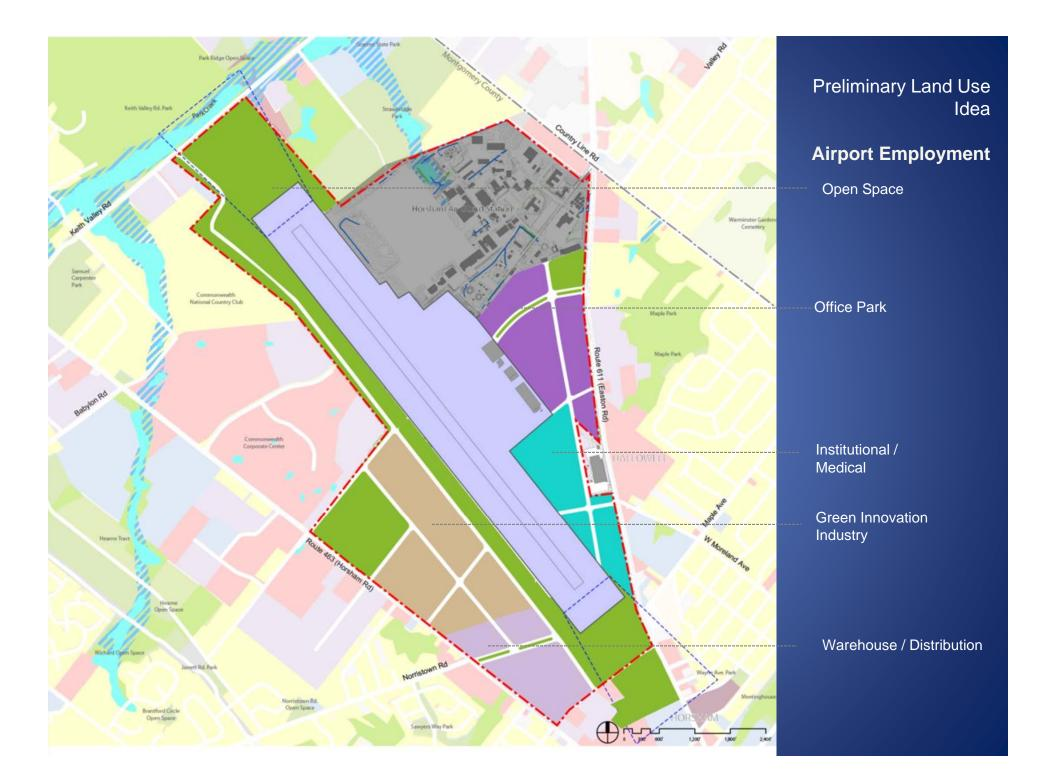
Central Park Neighborhood

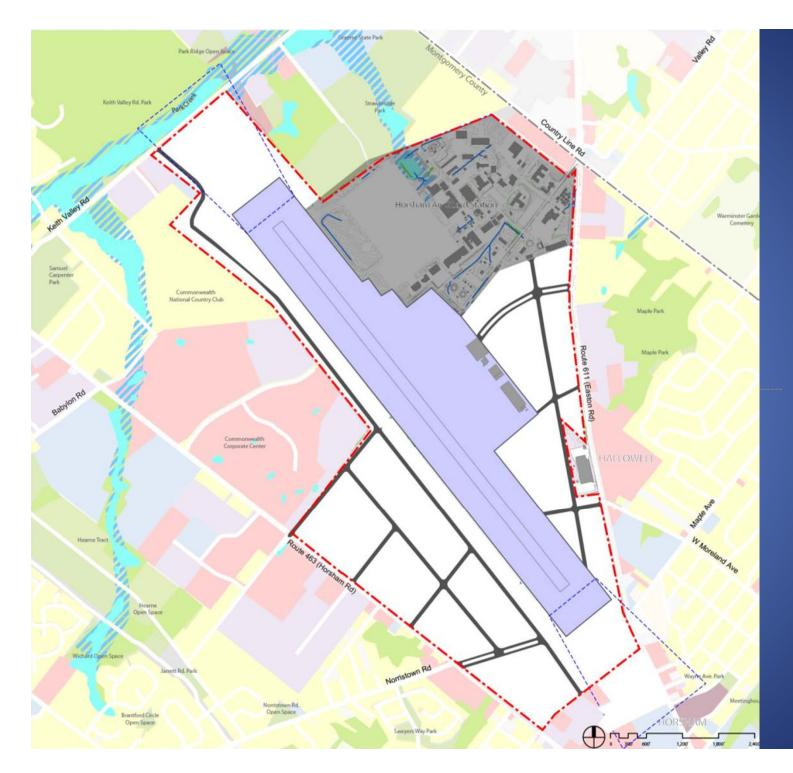
Street Network

Graeme State Park Park Ridge Opend ParkGee Keith Valley Rd. Park Horsham Air Guard Station ster Gard Cemetery Commonwealth National Country Club Maple Park Maple Park ute 611 (Easton Babylon Rd Rd Commonwealth Corporate Center HALLOWELL Hearne Tract e 463 (Horsham Ry Hearne Open Space Wichard Open Space od Jarrett Rd. Park Wayne Ave. Park Norristown Rd HORSHAM Open Space Brantford Circle Open Space Sawyers Way Park 2.400 1,800

Preliminary Land Use Idea

Central Park Neighborhood Open Space Network





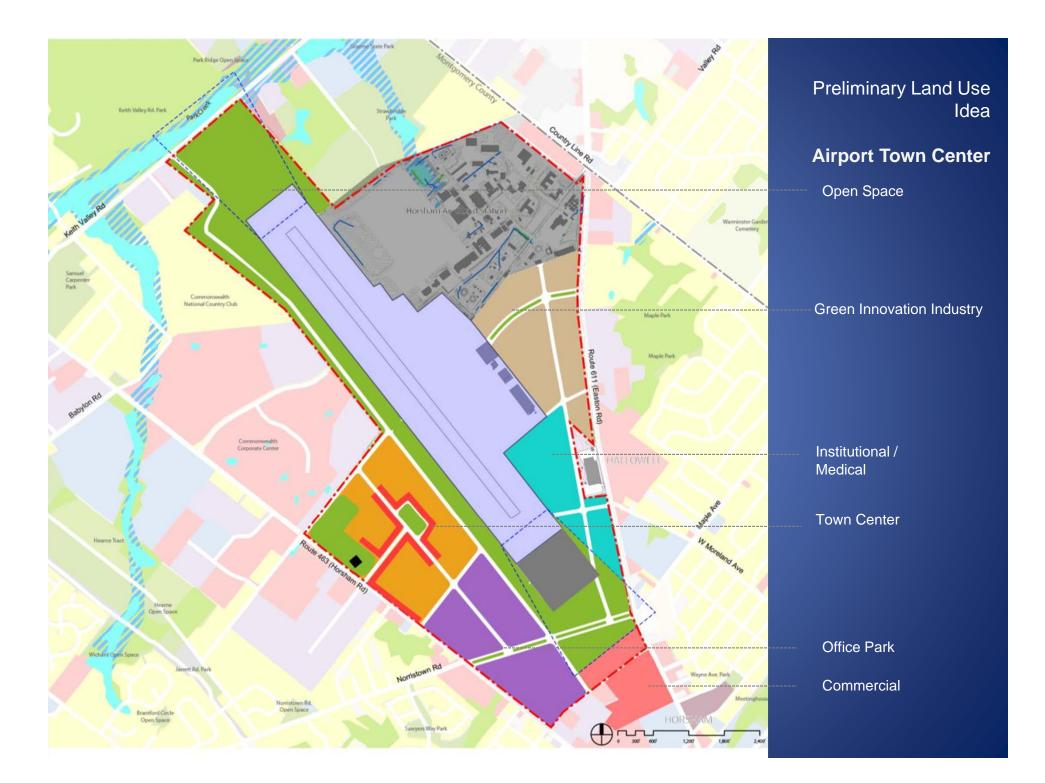
Airport Employment

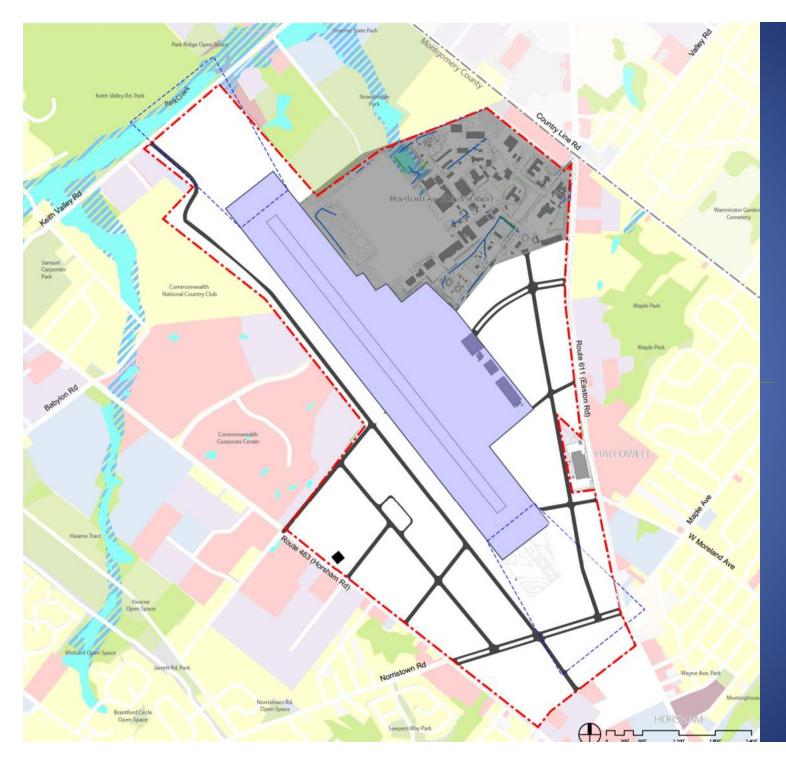
Street Network



Airport Employment

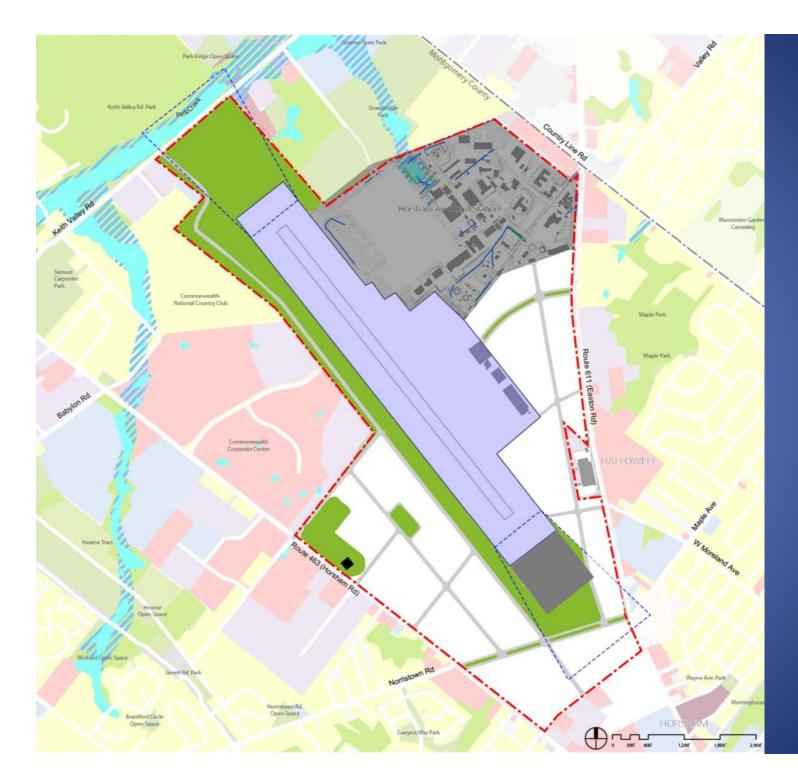
Open Space Network





Airport Town Center

Street Network



Airport Town Center

Open Space Network

Next Steps



Next Steps

- July
- August

Recommendations on NOI Submissions to HLRA Presentation of Three Redevelopment Plan Alternatives for Consideration by the HLRA Board

